CPOG 11th November 2016

Applying the Community Planning Outcomes Profile (CPOP) Tool to Moray communities

Presented to: Prevention Working Group Community Engagement Group

7th Sep 16
 1st Nov 16



Contents

- * Locality Planning context
- * Introduction to the Community Planning Outcomes Profile (CPOP) Tool
- * Comparing Outcomes for selected Moray Communities
 - * New Elgin West & New Elgin East
 - * Comparison of outcomes using CPOP tool
 - Comparison of relative deprivation SIMD tool
- * Summary

Locality Planning

Legislation

*

	Community
Em	powerment (Scotland)
	Act 2015
	2015 sap-6
-	
	Explanatory Notes have been produced to amout in the understanding of this Act and nos available separately
	69.75

Identifying Localities


- Natural communities
- * Community has:
 - Significant inequalities of outcome
 - Socio-economic disadvantage
 - Strong, robust understanding of:
 - * Local needs
 - * Local circumstances
 - * Community aspirations



Clear, evidence-based:

Tools

1. Community Profiles




- 2. CPOP
 - * Compare outcomes

Int	roduction	Conte
to be profiled	Nor will be public to confl	Sales CPP. Mikray
	Antonia diagna di Ancara di Antong Sultana and antona antona antona di Antona di Antong Sultania di Antona antong antona di Antong Sultania di Antona di Antong Antong Sultania di Antong Antona di Antong Sultania di Antong Sultania Antona di Antong Sultania Antong Sultania di Antong Sultania di Antong Antong Sultania di Antong Sultania di Antong Antong Sultania di Antong Antong Sultania di Antong Sultania di Antong Antong Sultania di Antong Antong Sultania di Antong Sultania di Antong Antong Sultania di Antong Antong Sultania di Antong Sultania di Antong Sultania di Antong Antong Sultania di Antong Sultania di Antong Sultania di Antong Antong Sultania di Antong Sultania di Antong Sultania di Antong Antong Sultania di Antong Sultania di Antong Sultania di Antong Antong Sultania di Antong Sultania di Antong Sultania di Antong Antong Sultania di Antong Sultania di Antong Sultania di Antong Antong Sultania di Antong Sultania di Antong Sultania di Antong Antong Sultania di Antong Sultania di Antong Sultania di Antong Antong Sultania di Antong Sultania di Antong Sultania di Antong Antong Sultania di Antong Sultania di Antong Sultania di Antong Sultania di Antong Antong Sultania di Antong Sultan	CPP and CPP and
tions for public tell you?	Commania De Andreamer d'au COM aux representations in characteristic d'autorite et d'Andreamer in characteristic d'autorite et d'Andreamer autorite de Commania	All 32 CF Similar C Inequality by 0
e conservaciónse ante a servicipante de conserva- neres a not herene de la companie de contar des a decanteres e la contaración des a decanteres e la contaración de la la conservación de la conservación de la la conservación de la conservación de la conservación de la conservación de la conservación de la decanteres de la conservación de la conservación de la conservación de la conservación de la conservación de la conservación	Research and the second	Community
s bis approach different?	Cogning development Depending to except to the paties defined and handless interpret as a built development interpret as a built development Design the serve planar with all constitute with pretoring the serve planar with all constitute with pretoring the serve planar with all constitute and how the	My Community
any, consistinging constants of the free constants of an altern trapping constants are chosen at ing partnerships in sergers constants for frain empirical against draw for constants for frain- ence is deviated. The constant or transmission of COS constants.	The start	
alay Jones) in Agencianad er Inner Marge for efter sommer, som at somme		

Locality Plans

LOCALITY PLAN

- Promote
- prevention
- Reduce
- inequalitie
- Build community capacity
- Clear priorities:
 - Improving local outcomes
 - Tackling inequalities
- CPP and community agreement
- Outcomes:
 - Long-term (10 year)
- Indicators/Targets:
 - * Short-term (1 year)
 - Medium-term (3 years)
- Partner resources



Tool created by the Improvement Service

- Uses existing data sources
- Allows quick overview comparisons between <u>communities throug</u>hout Scotland
- Identifies vulnerable communities and those improving most

6 Life Outcomes using 16 Measures

Life Outcome	Measure
Early Years	
Children have the best start in life, so that they have equal opportunities to succeed. Children are safe and nurtured, and have the life skills, confidence and opportunities to reach their potential. Young people are ready for life and work.	 % of babies at healthy birth weight Body Mass Index (BMI) of Primary 1 school children S4 Tariff Score % school leavers in positive and sustained destinations
Older People	
Older people are independent for longer and able to stay in their own homes as long as they wish.	5. Emergency hospital admissions per 100,000 population (65+)
Employment & Economic Growth	
Employment opportunities for all. People have satisfying, secure and suitable work. People live in a community with a thriving, expanding economy. People have the means to support themselves and their families with a standard of living that enables them to participate in society after paying all necessary bills.	 6. Employment rate 7. Median earnings for residents in LA area who are employed 8. % of population (aged 16-64) in receipt of out of work benefits 9. % of Children in poverty 10. Survival of newly born enterprises (3 year survival)
Safer & Stronger Communities	
People live in resilient, responsible and safe communities. People in vulnerable circumstances are protected. Community and public understand the role/place of public services. People feel engaged and feel they can influence their community. People do not feel isolated or lonely.	 Rate of recorded crimes per 10,000 population Total dwelling fires per 100,000 population
Health & wellbeing	
People live happy and healthy lives with a healthy life expectancy. People who need care are supported to live independently and confidently. Positive end of life.	 Mortality rates per 100,000 for people aged under 75 in Scotland Average score on the short version of the Warwick-Edinburgh Mental Wellbeing scale (SWEMWBS) Unplanned Emergency Hospital attendancies

Environment

People live in attractive, welcoming environments. People take pride in and look after their environment.

16. Carbon Emissions per capita

Selection of Measures

The criteria used to shortlist the measures were:

- Policy salience and relevance for prevention, outcome improvement and inequality reduction
- Localness
- Timeliness and longevity
- Create either a basis for action or provide context within which to target action

Limitation:

Much of the data is 2 or 3 years old

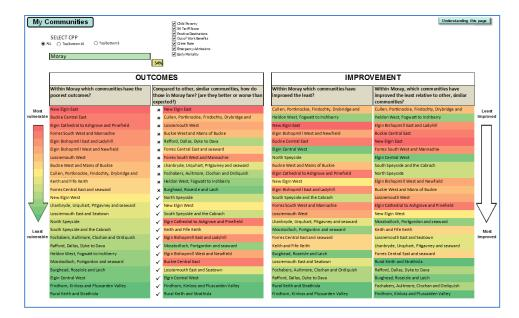
Gaps and Limitations

A work in progress

- Measures chosen after consultation with stakeholders, e.g. CPPs
- * Output profile will be reviewed and updated with stakeholders
- No consistent measure of outcomes currently available for:
 - * social inclusion/ loneliness
 - community empowerment/ resilience
 - early years development
 - emotional and physical wellbeing
 - lived experience in local environments
- Data timeliness
- Some key measures can't be disaggregated to local level

Comparing Community Outcomes

- Outcomes Within Moray which communities have the poorest outcomes?
- Outcomes Compared to other, similar communities, how do those in Moray fare?
- Improvement Within Moray which communities have improved the least?
- Improvement Within Moray, which communities have improved the least relative to other, similar communities?



Moray Communities – Vulnerability Ranking

· ·	SELECT CPP	54%	Positive Destinations Out of Work Benefits Crime Rate Emergency Admissions Early Mortality					_
	OU.	MES		IMPROVEMENT				
	Within Moray which communities have the poorest outcomes?	thos	pared to other, similar communities, how de e in Moray fare? (are they better or worse t ected?)		Within Moray which communities have improved the least?		Within Moray, which communities have improved the least relative to other, similar communities?	
	New Elgin East		New Elgin East		Cullen, Portknockie, Findochty, Drybridge and		Cullen, Portknockie, Findochty, Drybridge and	Least
ulnerable	Buckie Central East	×	Cullen, Portknockie, Findochty, Drybridge and		Heldon West, Fogwatt to Inchberry		Heldon West, Fogwatt to Inchberry	Improve
	Elgin Cathedral to Ashgrove and Pinefield	×	Lossiemouth West	\Box	New Elgin East		Elgin Bishopmill East and Ladyhill	
	Forres South West and Mannachie	×	Buckie West and Mains of Buckie	V	Elgin Bishopmill West and Newfield		Buckie Central East	
	Elgin Bishopmill East and Ladyhill	×	Rafford, Dallas, Dyke to Dava		Buckie Central East		New Elgin East	
	Elgin Bishopmill West and Newfield	×	Forres Central East and seaward		Elgin Central West	V	Forres South West and Mannachie	
	Lossiemouth West	×	Forres South West and Mannachie		North Speyside		Elgin Central West	
	Buckie West and Mains of Buckie	×	Lhanbryde, Urquhart, Pitgavney and seaward		Buckie West and Mains of Buckie		South Speyside and the Cabrach	
	Cullen, Portknockie, Findochty, Drybridge and	×	Fochabers, Aultmore, Clochan and Ordiquish		Elgin Cathedral to Ashgrove and Pinefield		North Speyside	
	Keith and Fife Keith	×	Heldon West, Fogwatt to Inchberry		New Elgin West		Elgin Bishopmill West and Newfield	
	Forres Central East and seaward	×	Burghead, Roseisle and Laich		Elgin Bishopmill East and Ladyhill		Buckie West and Mains of Buckie	
\Box	New Elgin West	K	North Speyside		South Speyside and the Cabrach		Lossiemouth West	
	Lhanbryde, Urquhart, Pitgavney and seaward		New Elgin West		Forres South West and Mannachie	N	Elgin Cathedral to Ashgrove and Pinefield	L ,
	Lossiemouth East and Seatown	1	South Speyside and the Cabrach		Lossiemouth West		New Elgin West	
$\mathbf{\nabla}$	North Speyside	✓	Elgin Cathedral to Ashgrove and Pinefield		Lhanbryde, Urquhart, Pitgavney and seaward	V	Mosstodloch, Portgordon and seaward	
Least	South Speyside and the Cabrach	✓	Keith and Fife Keith		Mosstodloch, Portgordon and seaward		Keith and Fife Keith	Most
Inerable	Fochabers, Aultmore, Clochan and Ordiquish	✓	Elgin Bishopmill East and Ladyhill		Forres Central East and seaward		Lossiemouth East and Seatown	Improve
	Rafford, Dallas, Dyke to Dava	√	Mosstodloch, Portgordon and seaward		Keith and Fife Keith		Lhanbryde, Urquhart, Pitgavney and seaward	
	Heldon West, Fogwatt to Inchberry	✓	Elgin Bishopmill West and Newfield		Burghead, Roseisle and Laich		Forres Central East and seaward	
	Mosstodloch, Portgordon and seaward	√	Buckie Central East		Lossiemouth East and Seatown		Rural Keith and Strathisla	
	Burghead, Roseisle and Laich	✓	Lossiemouth East and Seatown		Fochabers, Aultmore, Clochan and Ordiquish		Rafford, Dallas, Dyke to Dava	
	Elgin Central West	✓	Elgin Central West		Rafford, Dallas, Dyke to Dava		Burghead, Roseisle and Laich	
	Findhorn, Kinloss and Pluscarden Valley	✓	Findhorn, Kinloss and Pluscarden Valley		Rural Keith and Strathisla		Fochabers, Aultmore, Clochan and Ordiquish	
	Rural Keith and Strathisla	✓	Rural Keith and Strathisla		Findhorn, Kinloss and Pluscarden Valley		Findhorn, Kinloss and Pluscarden Valley	

Selecting Communities of Interest

* Similar communities with different outcomes:

*	Pair 1	New Elgin East				
		New Elgin West				
*	Pair 2	Buckie Central East				
		Buckie West and Mains of Buckie				
*	Pair 3	Lossiemouth West				
		Lossiemouth East and Seatown				
*	Pair4	Keith and Fife Keith				
-14	raii4	Rural Keith and Strathisla				

New Elgin East & New Elgin West exhibit largest differences out of this sample and both in same community type

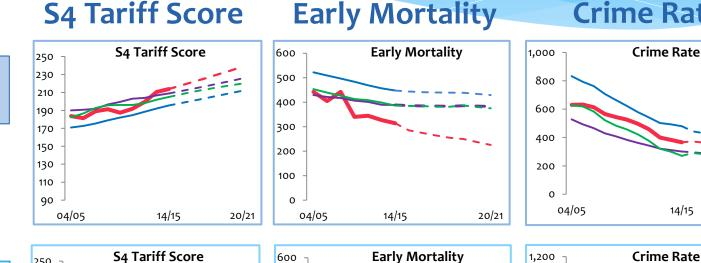


Comparator group description:

- Other Urban (settlements of 10,000 to 125,000 people)
- Community population structure Typical
- Median Household Income within 60-100% range of all communities in Scotland

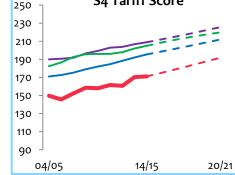
New Elgin West & New Elgin East - Different Outcomes

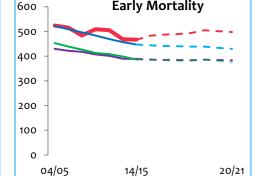


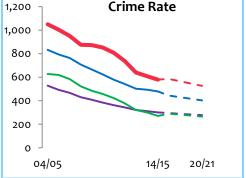




к	KEY TO CHARTS				
	New Elgin (West/East)	I			
	Group Average				
	Moray	l			
	Scotland				







20/21

14/15

Crime Rate

Comparison with similar Scottish communities

Comparator group description: (22 communities in the group)

- Other Urban (settlements of 10,000 to 125,000 people)
- Community population structure Typical
- Household Income 60-100%

New Elgin West & New Elgin East Combined outcomes

elected community in

in Scotland?

New Elgin West

How does a selected community in Moray compare to similar communities in Scotland?	How does the improvement rate of a sel Moray compare to similar communities
Moray - New Elgin East	Midlothian - Penicuik Southwest
East Dunbartonshire - Harestanes	East Dunbartonshire - Lenzie North
North Lanarkshire - Greenfaulds	Aberdeenshire - Inverurie North
Midlothian - Bonnyrigg South	Perth & Kinross - Viewlands, Craigie and Wellshill
South Lanarkshire - Nerston and EK Landward Area	South Lanarkshire - Nerston and EK Landward Area
Renfrewshire - Erskine Central	South Ayrshire - Heathfield
South Ayrshire - Heathfield	North Lanarkshire - Greenfaulds
South Lanarkshire - Hairmyres and Westwood West	West Lothian - Linlithgow Bridge
Angus - Arbroath Kirkton	Moray - New Elgin East
South Ayrshire - Castlehill and Kincaidston	South Lanarkshire - Hairmyres and Westwood West
Moray - New Elgin West	Midlothian - Bonnyrigg South
West Lothian - Bathgate West	Renfrewshire - Erskine Central
Aberdeenshire - Stonehaven South	Aberdeenshire - Stonehaven North
South Lanarkshire - Merryton and Meadowhill	Aberdeenshire - Stonehaven South
Midlothian - Penicuik Southwest	Falkirk - Stenhousemuir East
Aberdeenshire - Inverurie North	Moray - New Elgin West
Falkirk - Stenhousemuir East	Falkirk - Larbert Village and South Broomage
East Dunbartonshire - Lenzie North	Angus - Arbroath Kirkton
West Lothian - Linlithgow Bridge	South Lanarkshire - Merryton and Meadowhill
Perth & Kinross - Viewlands, Craigie and Wellshill	West Lothian - Bathgate West
Falkirk - Larbert Village and South Broomage	East Dunbartonshire - Harestanes
Aberdeenshire - Stonehaven North	South Ayrshire - Castlehill and Kincaidston

New Elgin East

How does a selected community in Moray compare to similar How does the improvement rate of a selected community in communities in Scotland? Moray compare to similar communities in Scotland? oray - New Elgin East Midlothian - Penicuik Southwest Fast Dunbartonshire - Lenzie North ast Dunbartonshire - Harestanes North Lanarkshire - Greenfaulds Aberdeenshire - Inverurie North Midlothian - Bonnyrigg South Perth & Kinross - Viewlands, Craigie and Wellshill South Lanarkshire - Nerston and EK Landward Area South Lanarkshire - Nerston and EK Landward Area Renfrewshire - Erskine Central South Ayrshire - Heathfield South Ayrshire - Heathfield North Lanarkshire - Greenfaulds Vest Lothian - Linlithgow Bridge South Lanarkshire - Hairmyres and Westwood Wes Angus - Arbroath Kirkton loray - New Elgin East South Ayrshire - Castlehill and Kincaidston South Lanarkshire - Hairmyres and Westwood West Moray - New Elgin West Midlothian - Bonnyrigg South Renfrewshire - Erskine Central West Lothian - Bathgate West Aberdeenshire - Stonehaven South Aberdeenshire - Stonehaven North South Lanarkshire - Merryton and Meadowhill Aberdeenshire - Stonebayen South Midlothian - Penicuik Southwest Falkirk - Stenhousemuir East Aberdeenshire - Inverurie North Moray - New Elgin West Falkirk - Stenhousemuir East Falkirk - Larbert Village and South Broomage East Dunbartonshire - Lenzie North Angus - Arbroath Kirkton West Lothian - Linlithgow Bridge South Lanarkshire - Merryton and Meadowhil Perth & Kinross - Viewlands, Craigie and Wellshill West Lothian - Bathgate West Falkirk - Larbert Village and South Broomage East Dunbartonshire - Harestanes berdeenshire - Stonehaven North South Ayrshire - Castlehill and Kincaidston

<u>West</u> 11th most vulnerable 7th most improved <u>East</u> Most vulnerable 14th most improved

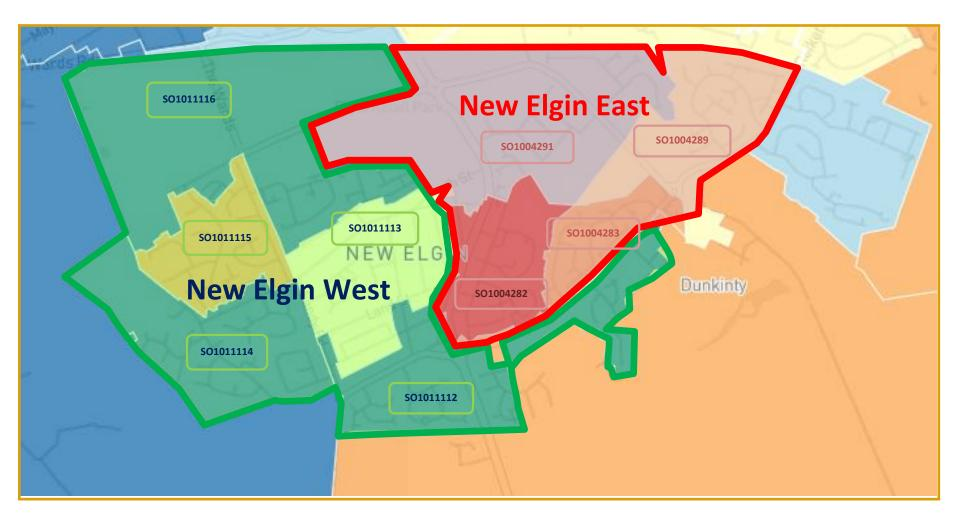
Summary

	Child Poverty (2012/13)	S4 Tariff Score (2010/11 – 2012/13)	Positive Destinations (2012/13)	Out-of-work Benefits (16- 64 year olds) (2012/13)	Crime Rate per 10,000 (2010/11)	Emergency Admissions per 10,000 (2012/13)	Early Mortality (2013/14)	Overall
New Elgin West	10.4%	199 pts	88.9%	12.7%	391	20,500	314	11 th most vulnerable
New Elgin East	16.1%	160 pts	83.3%	16.9%	643	21,878	467	Most vulnerable
Least vulnerable comparator community	Falkirk - Larbert Village and South Broomage	Falkirk - Larbert Village and South Broomage	Aberdeenshire - Stonehaven North	Aberdeenshire - Stonehaven North	Aberdeen shire - Inverurie North	Aberdeenshire - Stonehaven North	South Lanarkshire - Merryton and Meadowhill	Aberdeenshire - Stonehaven North
Outcome	4.8%	237 pts	98.5%	6%	112	18,875	276	
Most vulnerable comparator community	Midlothian - Bonnyrigg South	New Elgin East	New Elgin East	East Dunbartonshire - Harestanes	New Elgin East	South Lanarkshire - Nerston and EK Landward Area	East Dunbartonsh ire - Harestanes	New Elgin East
Outcome	21.4%	160 pts	83.3%	19.8%	643	32,719	501	
Moray	11.4%	198 pts	92.3%	12.3%	434	18,535	389	
Scotland	17.5%	188 pts	90%	18.5%	614	25,525	447	

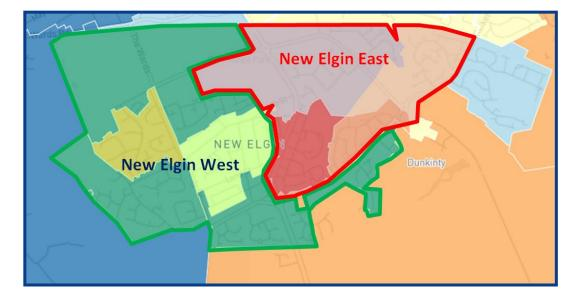
Comparison with Scottish Index of Multiple Deprivations Data

Based on "best-fit" SIMD datazones Scotland comprises 6,976 datazones, each with approximately 760 residents

Datazones matching most closely to intermediate geographies for New Elgin East & West



Multiple deprivations – All Measures

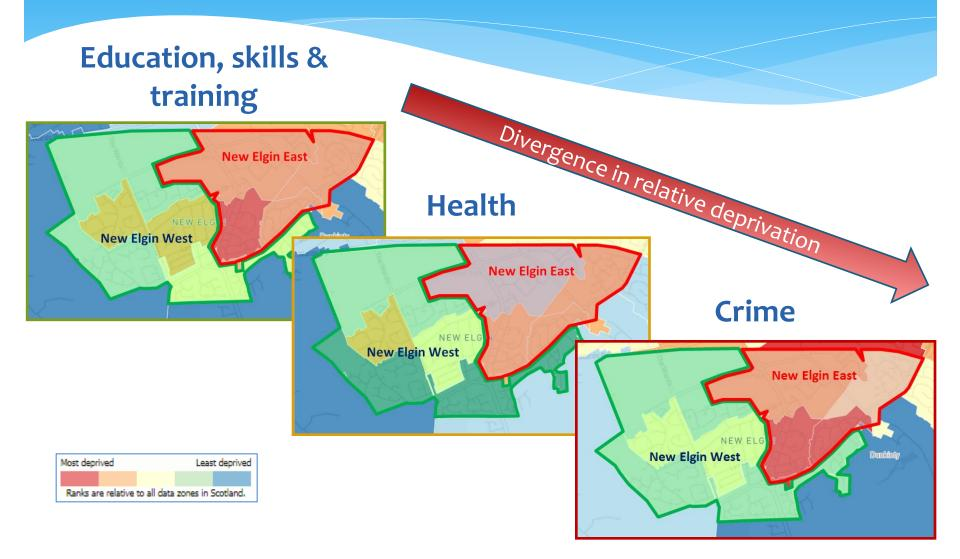




SIMD Measures:

- Income
- Employment
- Health
- Education, skills & training
- Housing
- Geographic access to services
- Crime

Differences in relative deprivation



Summary

- * New Elgin East and New Elgin West
 - Similar communities
 - * Markedly different outcomes
 - Differences possibly linked to 2 residential areas within New Elgin East

Development of Locality Plan(s)

How?

- * CPOP
- * SIMD
- Other data sources

Where?

- * Elgin High ASG
- * Other ASGs

Who?

- * Prevention WG
- * LMGs
- * CS Hub
- * Other?